

Trading Symbol (TSX-V: MTB; OTCQB: MBYMF Frankfurt: M9UA) 410-325 Howe Street Vancouver, British Columbia Canada V6C 1Z7

Fax: 1-888-889 4874 www.mountainboyminerals.ca

Tel: (604) 687-3520

Nirvana Epithermal Veins Extended On The Telegraph Copper-Gold Project In BC's Golden Triangle

- Newly found epithermal veins extend the Nirvana Zone 750 metres.
- Induced polarization (IP) and magnetotelluric (MT) survey now complete.
- A 4.5 square kilometre gossan several kilometres from the main target area displays evidence of a robust hydrothermal system.

Vancouver, B.C. –July 20, 2022 – Mountain Boy Minerals Ltd ("Mountain Boy" or the "Company") (TSX.V: "MTB"; OTCQB: MBYMF; Frankfurt: "M9U") announces that the field work underway is expanding the copper mineralized zones discovered last year. This work is directed at the Border Zone, an area that saw limited previous exploration as it straddled a property line before Mountain Boy consolidated the property last year. The Border Zone sits in the middle of a 6 km trend with evidence of porphyry-style mineralization previously identified to the north and south.

During the 2021 field season, numerous outcrop and talus samples grading more than 0.5% copper (up to 17.9%) were discovered 3.7 km southeast of the historic drilling at Dok in an area now known as Nirvana Bowl. (See the News Release December 13, 2021.) Work this season has discovered a series of epithermal-style veins up to 750 m west of Nirvana Bowl (Figure 1). The veins are interpreted to be related to an underlying porphyry system.

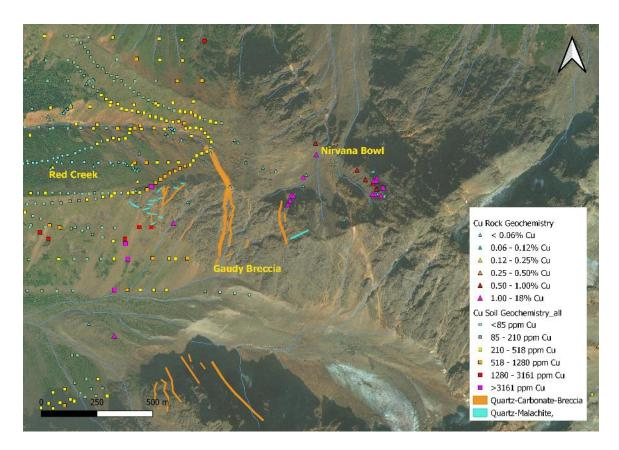


Figure 1 - Plan Map of the Nirvana Target

Two main styles of vein mineralization are observed, including quartz-carbonate hydrothermal breccia veins (Figure 2) and quartz-malachite>sulfide veins (Figure 3). The veins are hosted in a porphyritic to aphanitic andesite. Detailed photos of some of the representative styles of mineralization (Figure 4) include a) sample of massive sulphide, dominantly pyrite; b) massive pyrite with covellite; c) massive malachite>azurite>chrysocolla in a vuggy quartz vein.

Numerous felsic to intermediate intrusive rocks have been mapped in the vicinity of both styles of mineralized veins. Compositions range from rhyolitic to andesitic, including many porphyritic dykes. The majority of the dykes strike north-south, subparallel to hydrothermal breccia veins. Hydrothermal breccia crosscuts and contains clasts of recognizable dyke material. Dykes are variably altered, exhibiting both potassic and argillic alteration.

Lawrence Roulston, Mountain Boy's Chief Executive Officer, said, "Ongoing field work continues to validate the presence of at least one center of porphyry-style mineralization. The presence of visibly high-grade copper mineralization associated with veins and hydrothermal breccias is indicative of proximity to a porphyry system and may well constitute a target in its own right."



Figure 2 - Photograph of quartz-carbonate hydrothermal breccia veins.




Figure 3 - Photograph of quartz-malachite>sulfide veins




Figure 4 - a) massive pyrite; b) massive pyrite with secondary covellite; c) massive malachite>sulphide vuggy quartz vein.

Other Targets on the Property

Several other targets are also being further explored, including the Strata Mountain Zone. A 4.5 sq.km area of gossanous weathering 4km east of the Dok target is currently being prospected and sampled with a view to assessing potential for porphyry style mineralization (Figure 4). Field observations to-date show that the area is occupied by a dense swarm of potassic altered dykes separated by very distinctive orange corridors of quartz-sericite-pyrite alteration of between 1 and 50m width. Within these corridors, zones of very strong gossan can be seen. In deeper incised areas the gossans are seen to be the result of intense supergene oxidation of up to 20% sulphide (including pyrite). Field observations indicate that the intrusive and hydrothermal activity occurred during the Early Jurassic geological period, associated with the bulk of the porphyry systems in the Golden Triangle.

The area has the visual characteristics and scale of a porphyry system, including the dyke swarm and the large areas of iron oxides after sulphides (now largely supergene oxidized). Work is underway to determine if this mineralized area is part of the same system as the Dok trend or is a distinct mineralizing system.



Figure 5 - Typical appearance of the strongly pyritic and supergene oxidized rocks located between members of the potassic altered dyke swarm.

The 252 square kilometre Telegraph Project is located in BC's Golden Triangle, in the vicinity of several large porphyry deposits including Galore Creek (Teck - Newmont), Schaft Creek (Teck - Copper Fox), Big Red (Libero Copper and Gold), Saddle and Saddle North (Newmont) and the operating Red Chris copper-gold mine (Newcrest - Imperial Metals).

Stock Option Grant

The Company also announces the grant of stock options to its employees and consultants for an aggregate of 600,000 shares at an exercise price of \$0.17 for a term of 5 years, expiring on July 12, 2027.

About Mountain Boy Minerals

Mountain Boy has six active projects spanning 624 square kilometres (62,464 hectares) in the prolific Golden Triangle of northern British Columbia.

1. The American Creek project is centered on the historic Mountain Boy silver mine and is just north of the past producing Red Cliff gold and copper mine (in which the Company holds an interest). The American Creek project is road accessible and 20 km from the deep-water port of Stewart.

- 2. On the BA property, 182 drill holes have outlined a substantial zone of silver-lead-zinc mineralization located 4 km from the highway.
- 3. Surprise Creek is interpreted to be hosted by the same prospective stratigraphy as the BA property and hosts multiple occurrences of silver, gold and base metals.
- 4. On the Theia project, work by Mountain Boy and previous explorers has outlined a silver bearing mineralized trend 500 metres long, highlighted by a 2020 grab sample that returned 39 kg per tonne silver (1,100 ounces per ton).
- 5. Southmore is located in the midst of some of the largest deposits in the Golden Triangle. It was explored in the 1980s through the early 1990s and was overlooked until Mountain Boy consolidated the property and confirmed the presence of multiple occurrences of gold, copper, lead and zinc.
- 6. The Telegraph project has a similar geological setting to major gold and copper-gold deposits in the Golden Triangle. The MTB geological team assembled the results of work spanning several decades by more than 50 companies, each working on small target areas.

The technical disclosure in this release has been read and approved by Andrew Wilkins, B.Sc., P.Geo., a qualified person as defined in National Instrument 43-101.

On behalf of the Board of Directors:

Lawrence Roulston
President & CEO

For further information, contact:

Caroline Klukowski info@mountainboyminerals.ca Tel:604.763.873

NEITHER TSX VENTURE EXCHANGE NOR ITS REGULATION SERVICES PROVIDER (AS THAT TERM IS DEFINED IN THE POLICIES OF THE TSX VENTURE EXCHANGE) ACCEPTS RESPONSIBILITY FOR THE ADEQUACY OR ACCURACY OF THIS RELEASE.

This news release may contain certain "forward looking statements". Forward-looking statements involve known and unknown risks, uncertainties, assumptions and other factors that may cause the actual results, performance or achievements of the Company to be materially different from any future results, performance or achievements expressed or implied by the forward-looking statements. Any forward-looking statement speaks only as of the date of this news release and, except as may be required by applicable securities laws, the Company disclaims any intent or obligation to update any forward-looking statement, whether as a result of new information, future events or results or otherwise.